

UPCOUNTY CITIZENS ADVISORY BOARD

MEETING MINUTES JUNE 26, 2023

2022-2023 Board Members and Committees						
Attendance	Name	Area	Committee			
Υ	Wayne Jacas, Chair	Boyds/Clarksburg	Executive			
			Committee			
N	Amanda Hunt Franklin, 1st Vice	Poolesville	Executive			
	Chair		Committee			
Υ	Andrew Saundry, 2nd Vice Chair	Germantown	Executive			
			Committee			
N	Matilda Adu	N. Potomac/Potomac	Quality of Life,			
			Chair			
Υ	Steven Augustino	Gaithersburg	Quality of Life			
Υ	Susan Baldeh	Boyds/Germantown	Quality of Life			
N	Robert Bartlett	Germantown	Land Use			
N	Christel Bivens	Germantown	Land Use, <i>Chair</i>			
N	Hassan Dixon	Germantown	Quality of Life			
N	Jay Guan	Clarksburg				
Υ	Mary Hoel	Laytonsville	Land Use			
Υ	Revonne Johnson	Germantown	Quality of Life			
Y	Paul Klee	Darnestown	Land Use			
N	Paul Li	Shady Grove				
N	Tangela Nichols	Boyds/Clarksburg	Quality of Life			
Υ	Christopher O'Brien	Gaithersburg	Quality of Life			
N	Arlene Proebsting	Dickerson	Land Use			
Y	Steve Robinson	Damascus				
Υ	Kraig Walsleben	Damascus	Land Use			
N	Steve Wambo Kamga	Potomac				



UPCOUNTY CITIZENS ADVISORY BOARD

- I. Meeting Called to Order
- II. Roll call taken by Chair Wayne Jacas
- III. Approval of May 15, 2023, meeting summary.
- IV. Chairperson Report
 - a. Discuss BCC Required Training for each board member.
 - b. Discussed nomination of officers
 - i. Initial Nomination of Andrew Saundry (Chair) by Wayne Jacas, Amanda Hunt Franklin (1st Vice Chair) by Andrew Saundry
- V. Police Report summary given by Commander Dillman, Commander Pallas, and Commander Stancliff.
 - a. Last 30 days 4 shootings and one homicide
 - b. Increase in Kia and Hyundai car thefts.
 - c. June 24th shooting around Walkers Choice Road.
- VI. The board received a presentation on the Clarksburg Master Plan & Hyattstown Special Study Area by Montgomery County Planning Department.
 - a. Presenters are Jamey Pratt and Patrick Butler, Master Plan Co-leads.
 - b. Presentation attached to minutes.
- VII. Update from the County Council: Representatives from Luedtke, Albornoz, Glass, Balcombe, and Katz.
 - a. Whites Ferry requested a hearing.
 - b. Security camera rebate program.
 - c. Farm visits and District 7 farm tour.
 - d. Safe Street Act
- VIII. Community Concerns (maximum of 3 minutes, please) None
- IX. Adjourned



CLARKSBURG GATEWAY Sector Plan

Montgomery Planning

Upcounty Division

6/26/2023



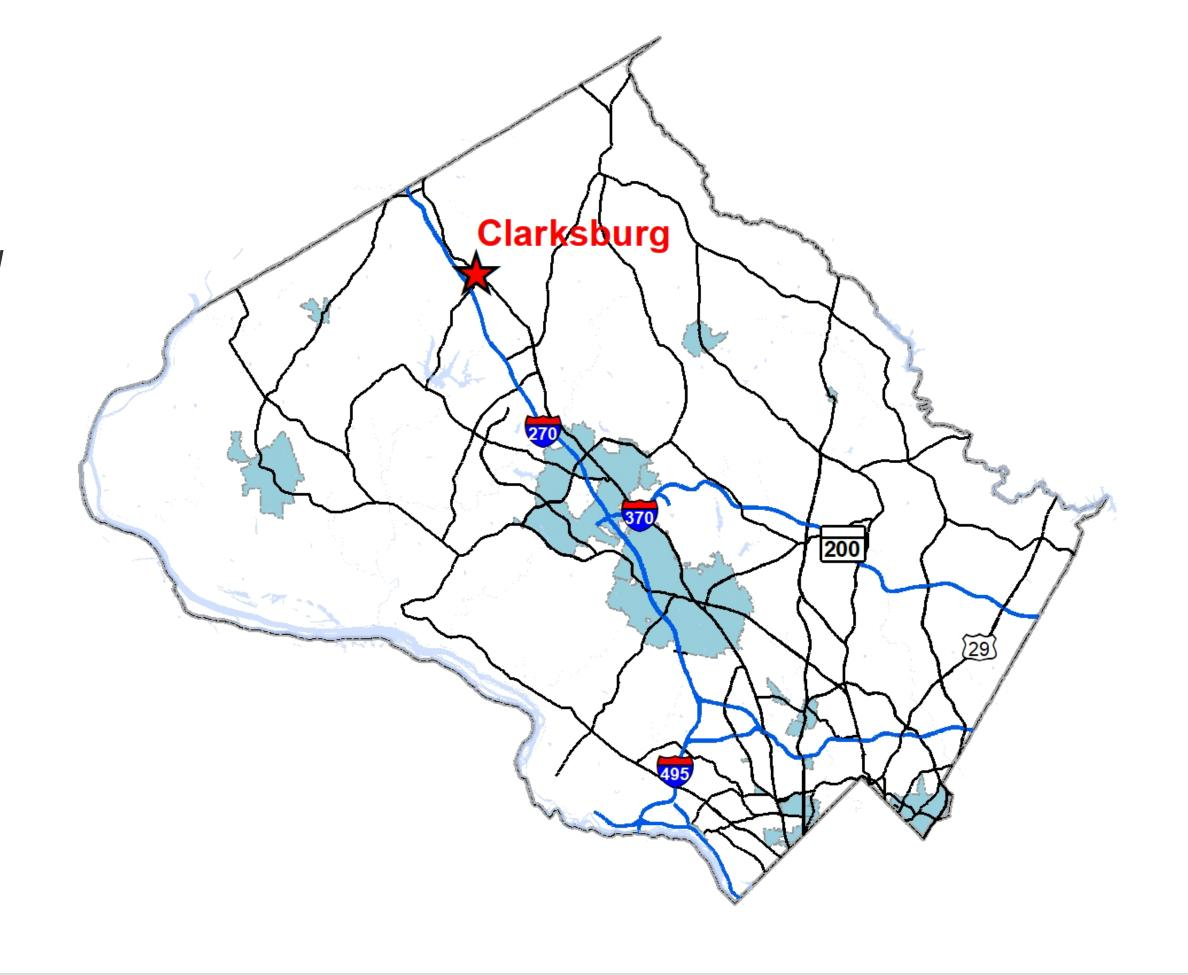
Clarksburg Gateway Sector Plan

Upcounty Citizens Advisory Board



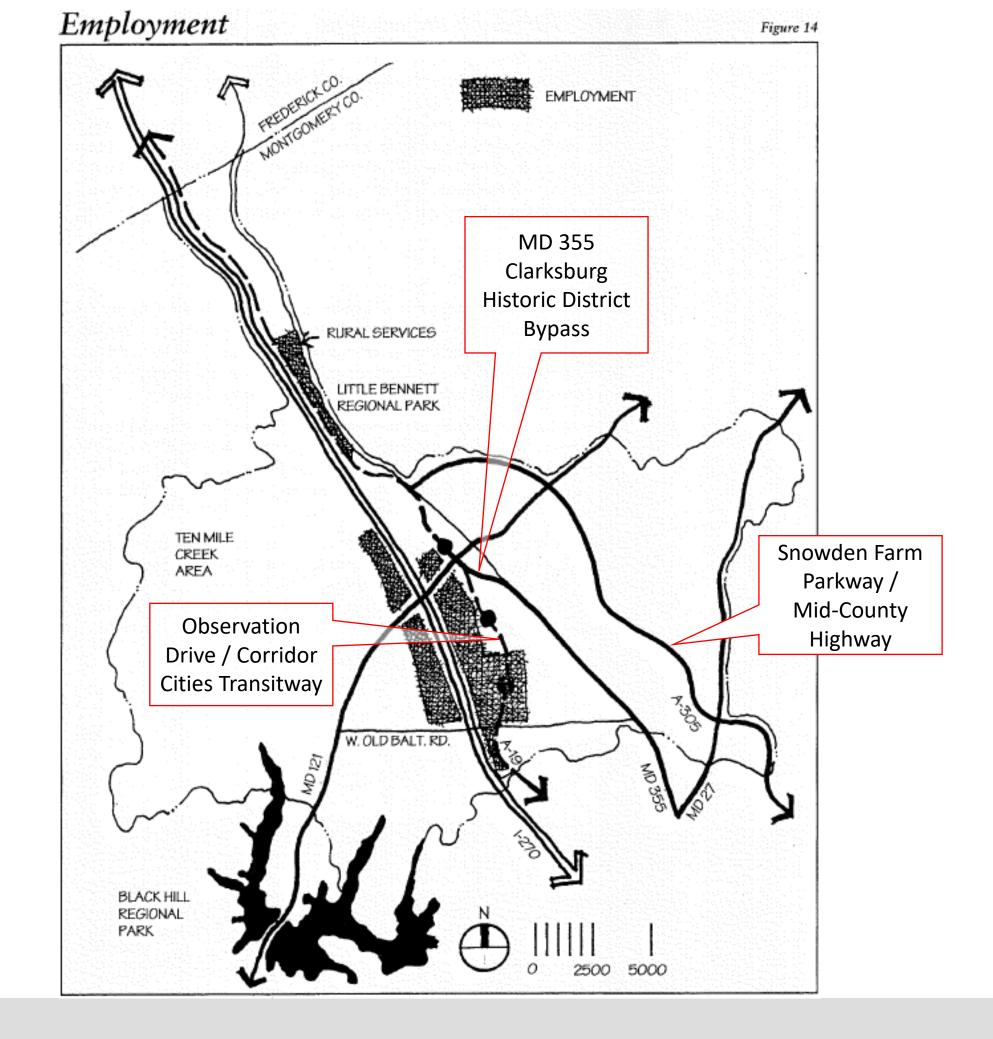
Overview

- First update to the 1994 Clarksburg Master Plan and Hyattstown Special Study Area since the 2014 10 Mile Creek Area Limited Amendment
- 969 acres



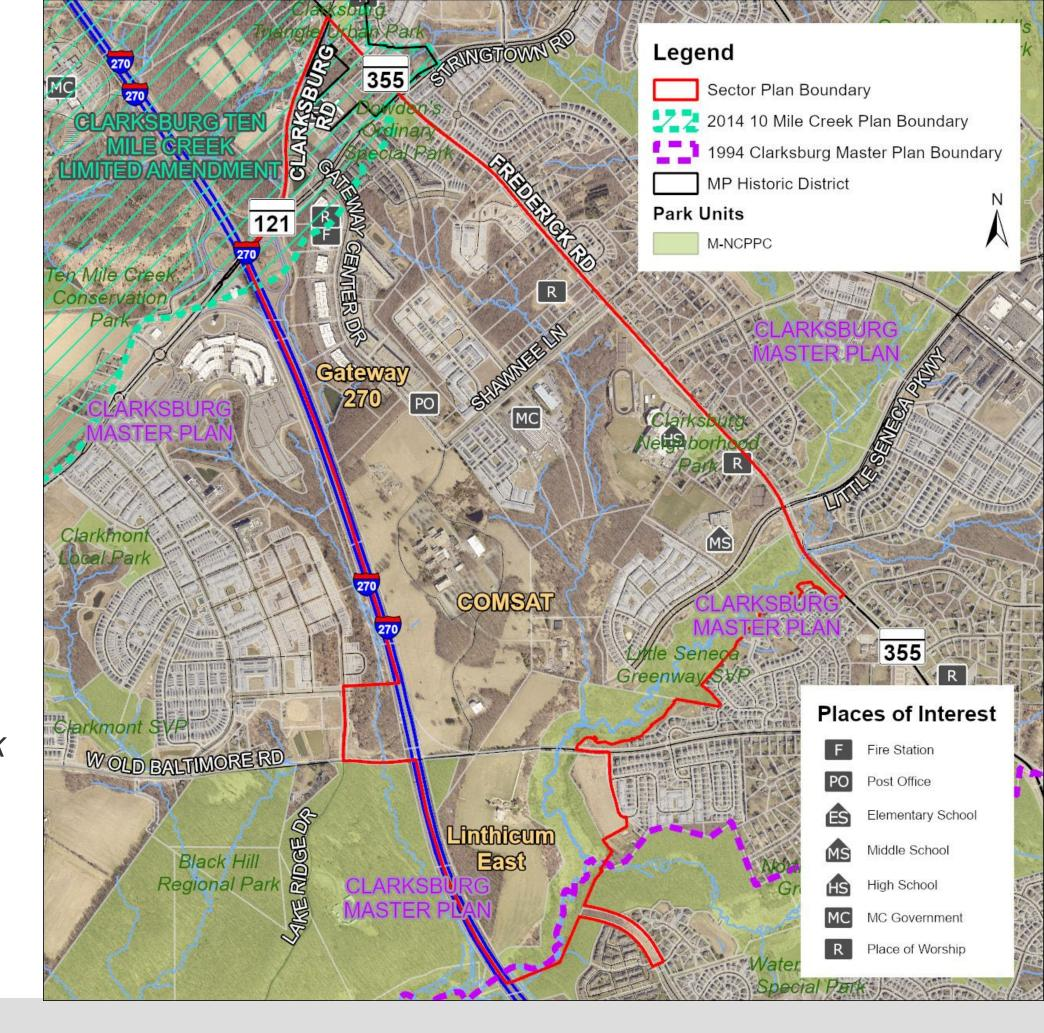
Employment Areas

- 1994 Plan's employment centers
- The northern and western areas are developed or developing according to the 1994 Plan
- The eastern employment area has a significant amount of potential future development
- Planned transportation network still unbuilt



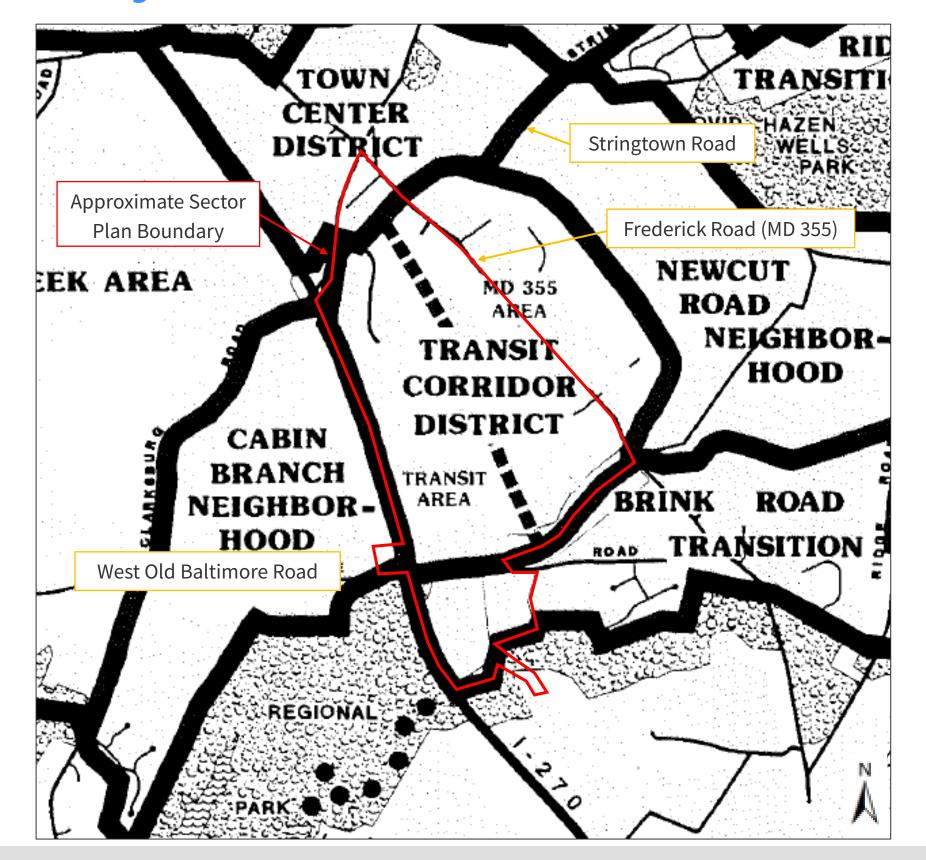
Plan Boundary

- Consists of major employment centers planned in Clarksburg
- Includes several residential developments, public schools, parks, and vacant or underdeveloped properties
- Other areas in Clarksburg have largely been developed according to the 1994 Plan or have been evaluated as part of the 2014 10 Mile Creek Area Limited Amendment, and as a result have not been included in the plan area



Proposed Boundary & Study Area


- I. Transit Corridor District
 - Gateway 270
 - COMSAT
- II. Brink Road Transition Area
 - Linthicum East
- III. Town Center District
- IV. Cabin Branch Neighborhood





Previous Planning Efforts

Background

- 1964-1993: ...On Wedges and Corridors
- 1994 Clarksburg Master Plan and Hyattstown Special Study Area
- 2011 Clarksburg Master Plan and Hyattstown Special Study Area Limited Amendment
- 2014 10 Mile Creek Area Limited Amendment
- 2022 Corridor Forward: The I-270 Transit Plan
- 2022 Thrive Montgomery 2050













Thrive Montgomery 2050

Background

• 2022 Thrive Montgomery 2050





Other Policies and Programs

- Climate Action Plan
- Vision Zero
- Complete Streets Design Guide
- Bicycle Master Plan
- Pedestrian Master Plan
- Parks, Recreation & Open Space
 Plan
- Racial Equity & Social Justice



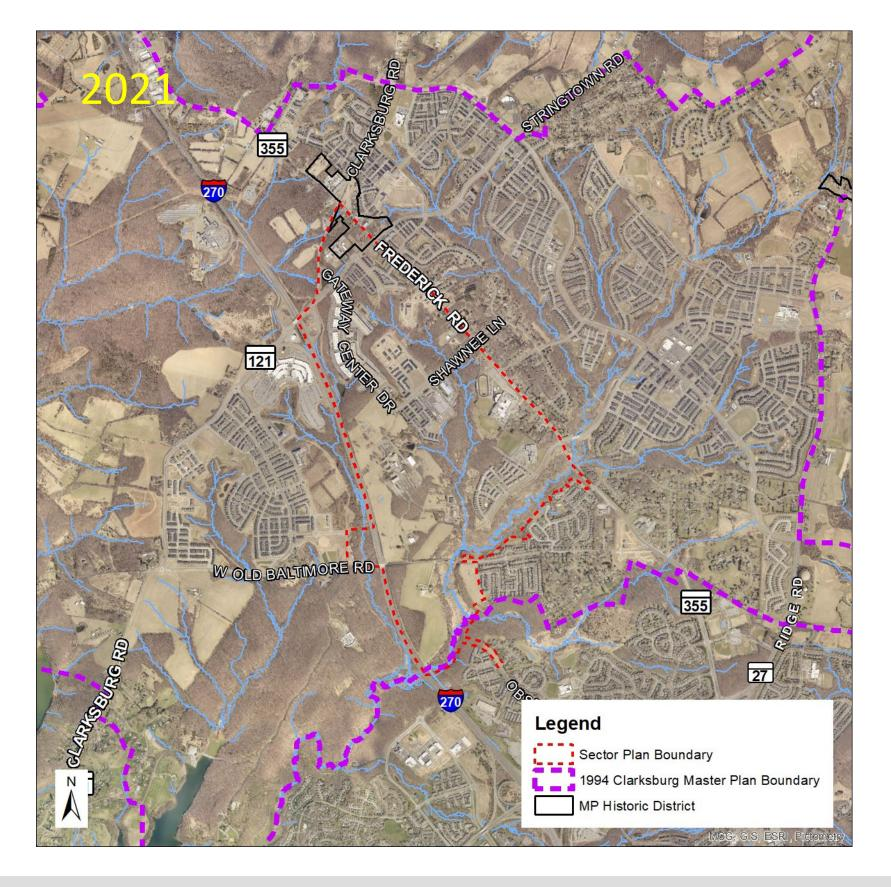
Why Update the 1994 Plan Now?

- 2021: Planning Board & County Council support
 Master Plan Amendment
- Focus on partially or undeveloped portions of the Clarksburg employment areas
- Adjustments to other recommendations in previous master plans, including for transportation corridors, an interchange, retail development staging, and the environment
- Evaluate land use, zoning, transportation, and environmental recommendations for the plan area to determine if a new mix of land uses and zoning would be more appropriate

Table 2	Summary of Maximum Geographic Area*	Summary of Maximum End-State Development Potential Geographic Area*				
	Planning Subarea	Acres	Dwelling Units*	Employment and Retail (Square Feet)		
	Town Center District	635	2,600	770,000		
	Transit Corridor District	990	2,790	3,300,000 – 5,000,000**		
	Newcut Road Neighborhood	1,060	4,660	109,000		
	Cabin Branch Neighborhood	950	1,950	2,420,000		
	Ridge Road Transition Area	900	540	26,000		
	Brink Road Transition Area	860	1,000	871,000		
	Hyattstown Special Study Are	a 687	150	155,000		
	Ten Mile Creek Area	3,588	1,240	960,000		
	Totals	9,670 ***	14,930 ***	8,611,000 – 10,311,000 ***		

Development History: Then & Now





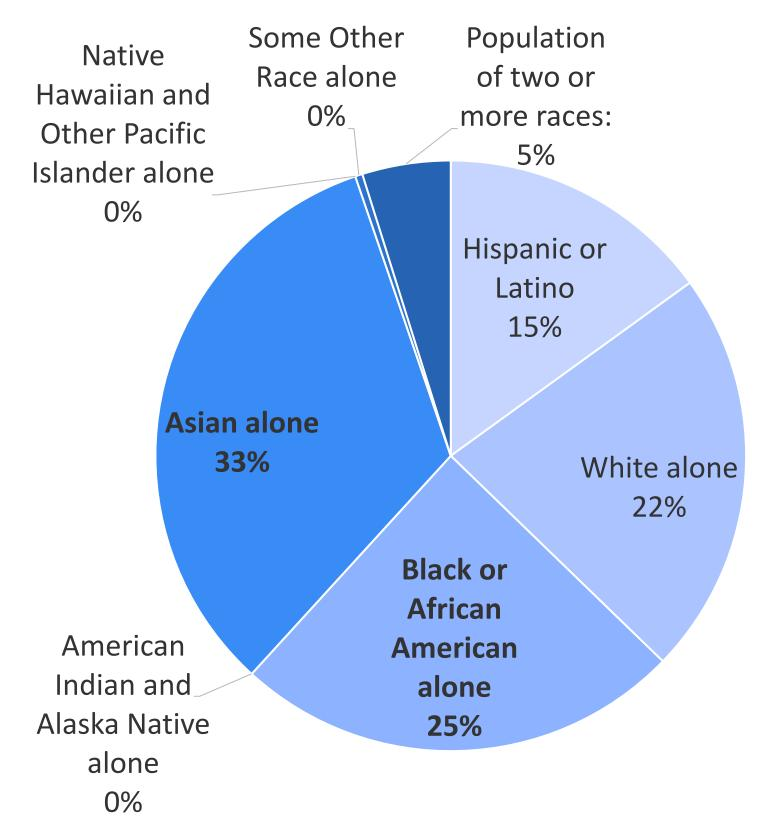
Community Snapshot

Demographics

- Clarksburg area population is 29,051 (Census Bureau's Census Designated Place)
- 2,768 people living in 917 housing units within the Plan boundary (2020 Census)
- 1,104 housing units within the Plan boundary today + approval for 184 MF units
 - Majority single family homes mostly townhouses
- 88% owner-occupied in Clarksburg
- \$152,917 Median Household income



Community Snapshot: Racial & Ethnic Population



Racial or Ethnic Group	Population in Plan Area	Percentage of Total in Plan Area	Percentage for Overall Montgomery County
Hispanic or Latino	416	15%	20%
White alone	615	22%	41%
Black or African American alone	679	25%	18%
American Indian and Alaska Native alone	0	0%	0%
Asian alone	913	33%	15%
Native Hawaiian and Other Pacific Islander alone	0	0%	0%
Some Other Race alone	11	0%	1%
Population of two or more races	134	5%	5%

Source: 2020 Decennial Census

- · Community Identity, Connection, and Social Capital
- Land Use and Staging
- Housing
- Transportation, Access, and Connectivity
- Environmental Resilience

- Urban Design
- Parks and Public Open Space
- Community Facilities (including schools)
- Economic Development
- Historic Resources

COMMUNITY IDENTITY, CONNECTION, AND SOCIAL CAPITAL

- Engage with the community members to understand the cultures and elements unique to the area
- Examine the relationship between the built environment, physical activity, and social capital





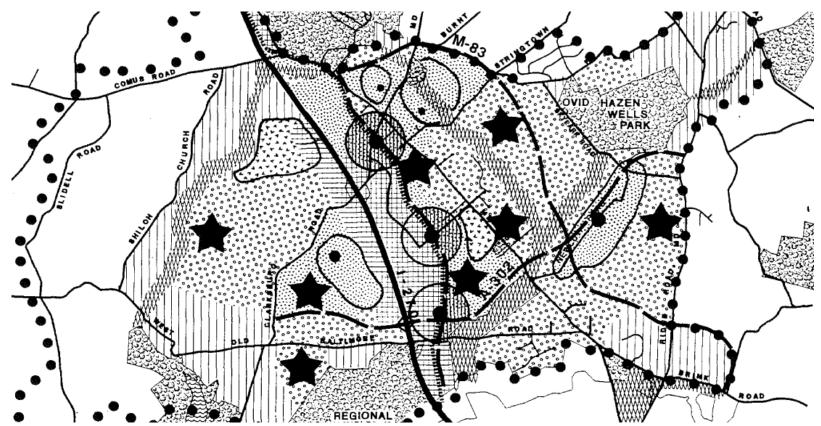




LAND USE AND STAGING

- Evaluate land use recommendations in Clarksburg's employment areas
- Evaluate the current zoning designations in the Plan area and explore right-sizing zoning
- Assess 1994 Plan staging requirements





HOUSING

- Plan will operate under the guidance of the adopted Thrive Montgomery 2050 housing goals
- Look for ways to encourage the production of more housing to better match supply with demand, plan for a wide range of housing types and sizes
- Examine existing zoning and land uses in the Plan area to determine how, where, and what types of new residential development should be pursued










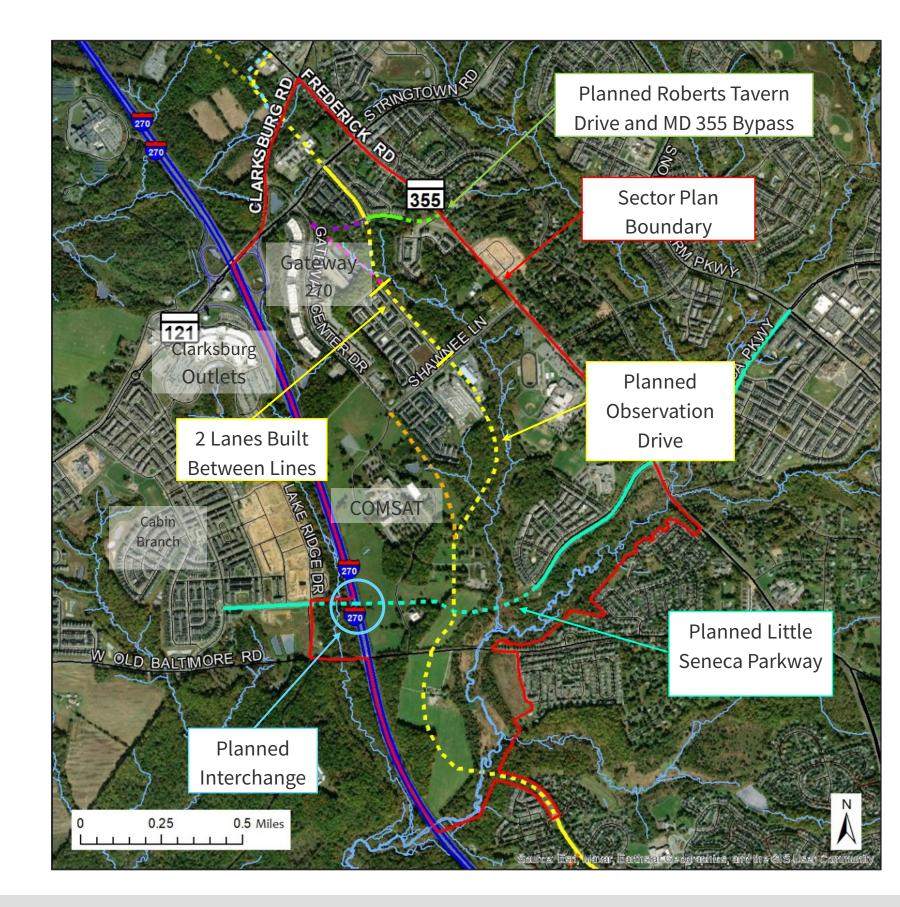


TRANSPORTATION, ACCESS, AND CONNECTIVITY

- Analyze existing street, bicycle, pedestrian, transit network recommendations
 - Linkages between neighborhoods to/from community resources
- Implementation of Vision Zero principles





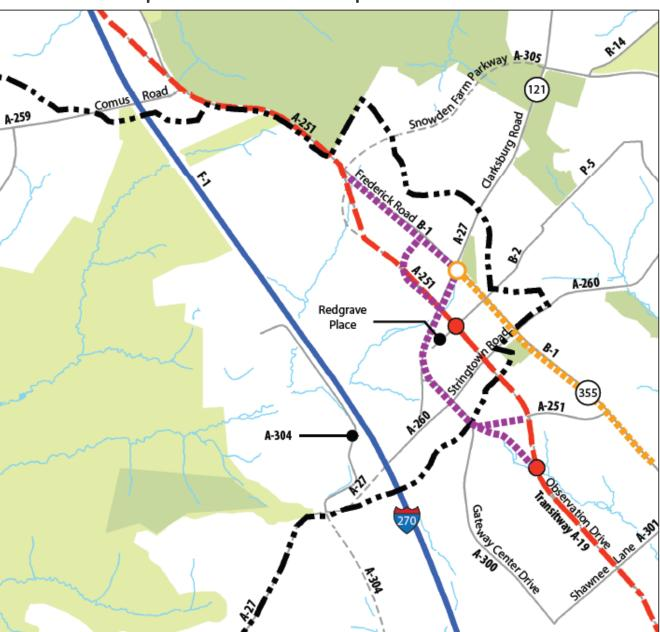


ROAD NETWORK RECOMMENDATIONS

1994 Transportation Concept

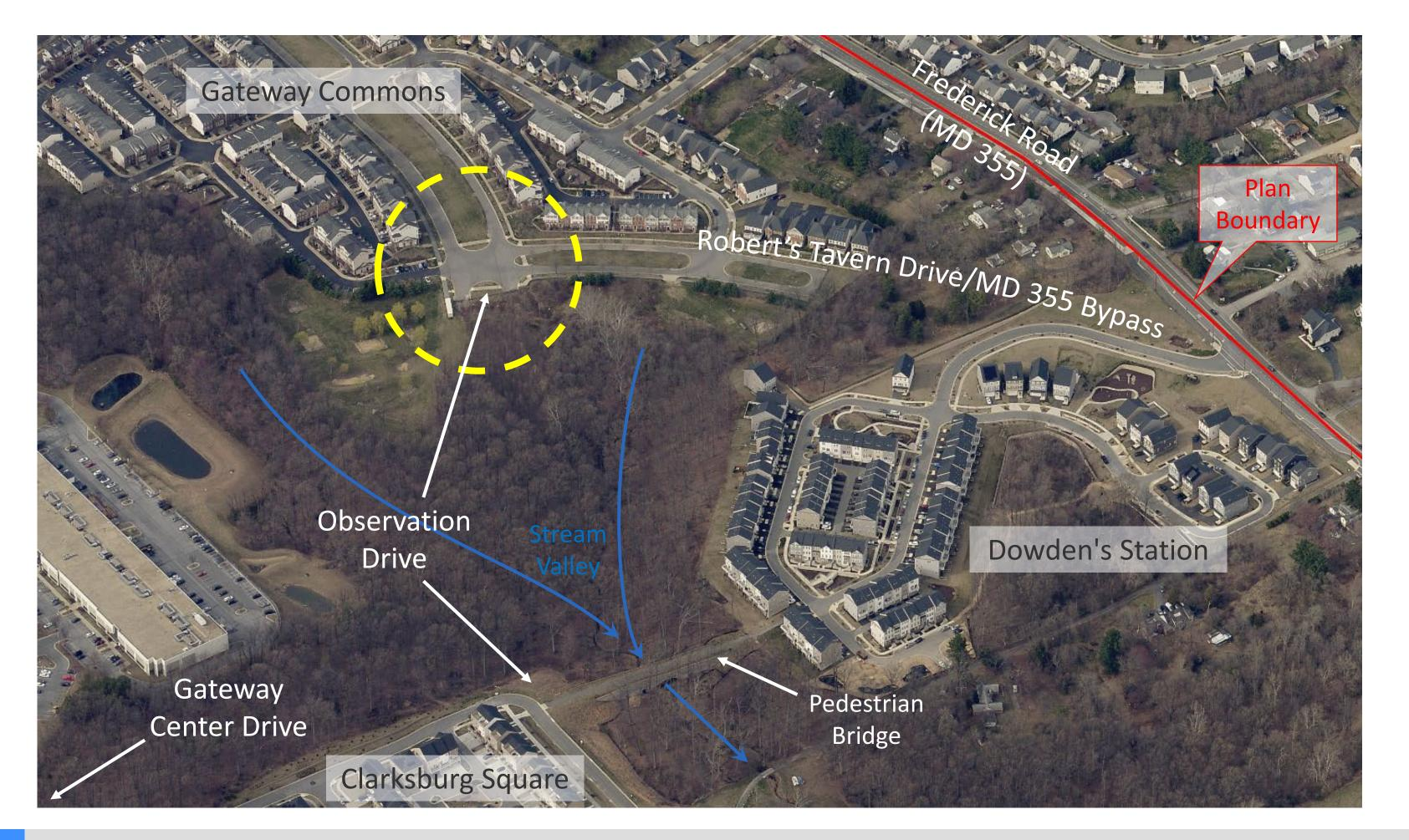
BALTIMORE ROAD A-307-

2014 Transportation Concept



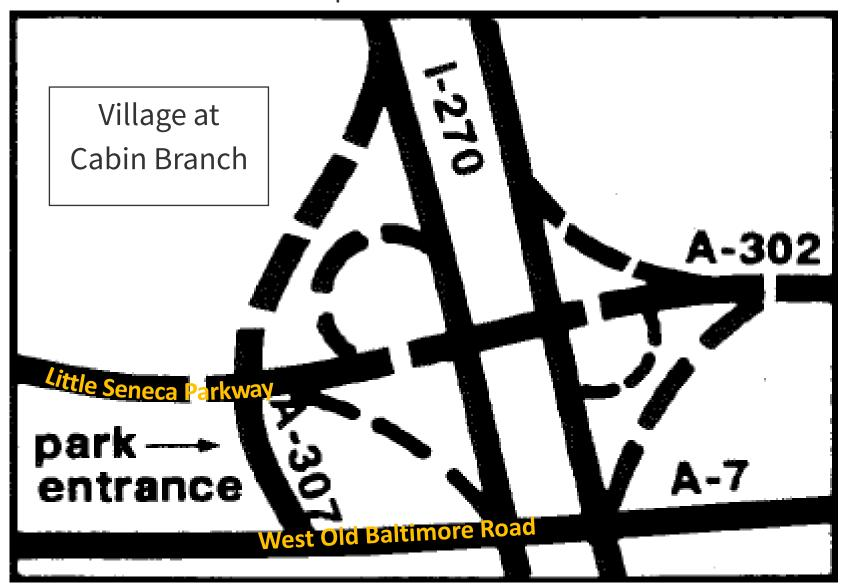
Gateway Center/Observation Drive Alt. Alignment



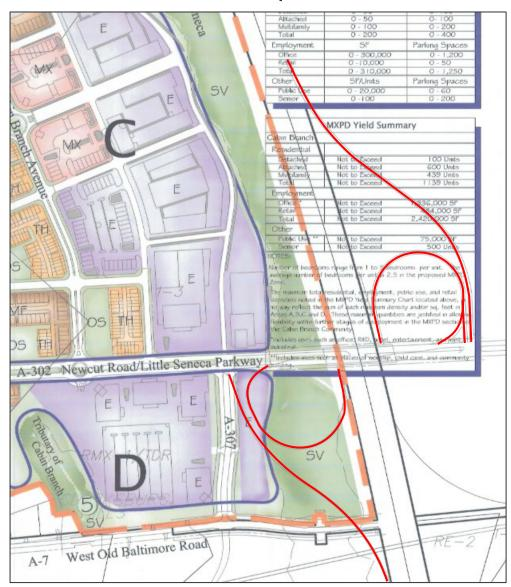


ROAD NETWORK RECOMMENDATIONS (CONT'D)

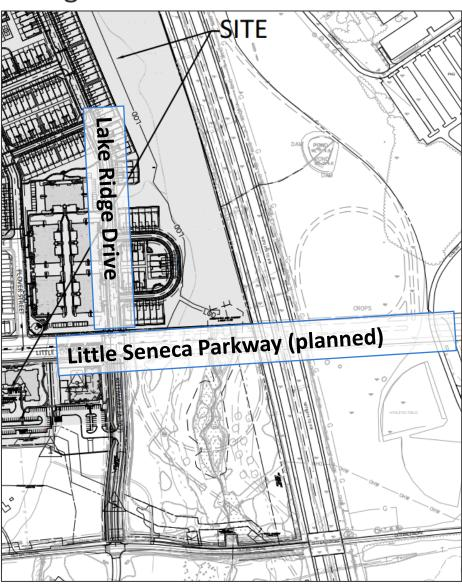
1994 Master Plan Concept



Cabin Branch Development Plan

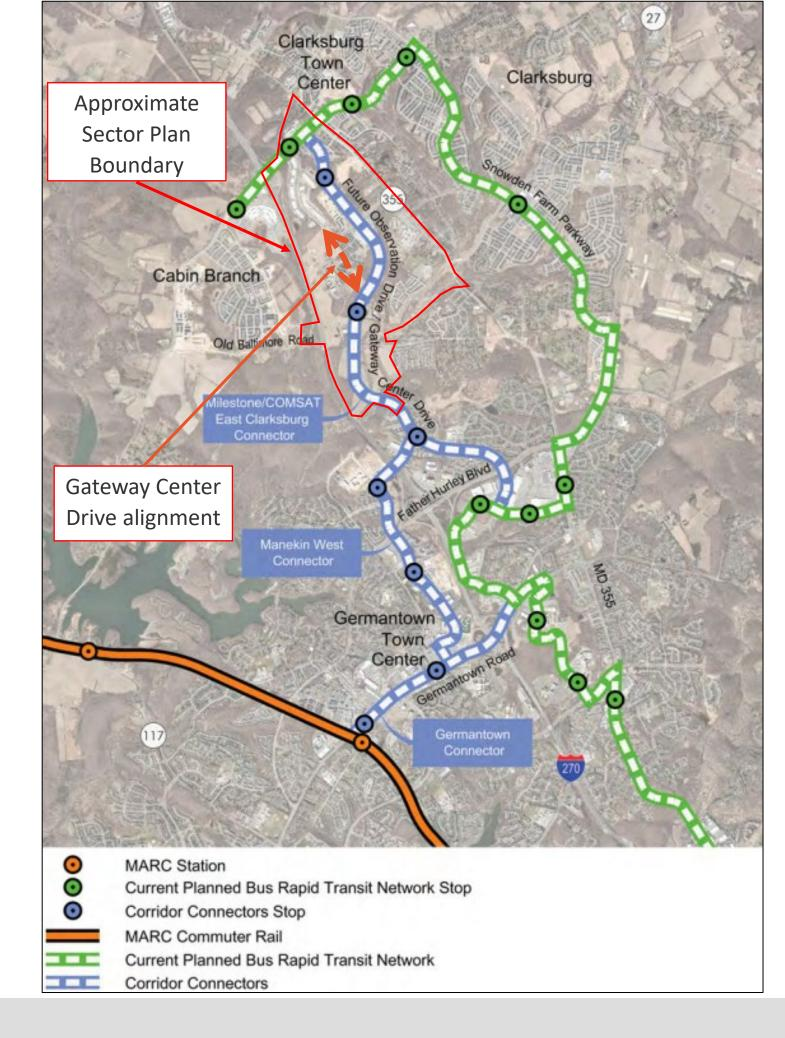


Village at Cabin Branch Site Plan



TRANSIT RECOMMENDATIONS

- 'Corridor Connectors'
 - Observation Drive or Gateway Center Drive

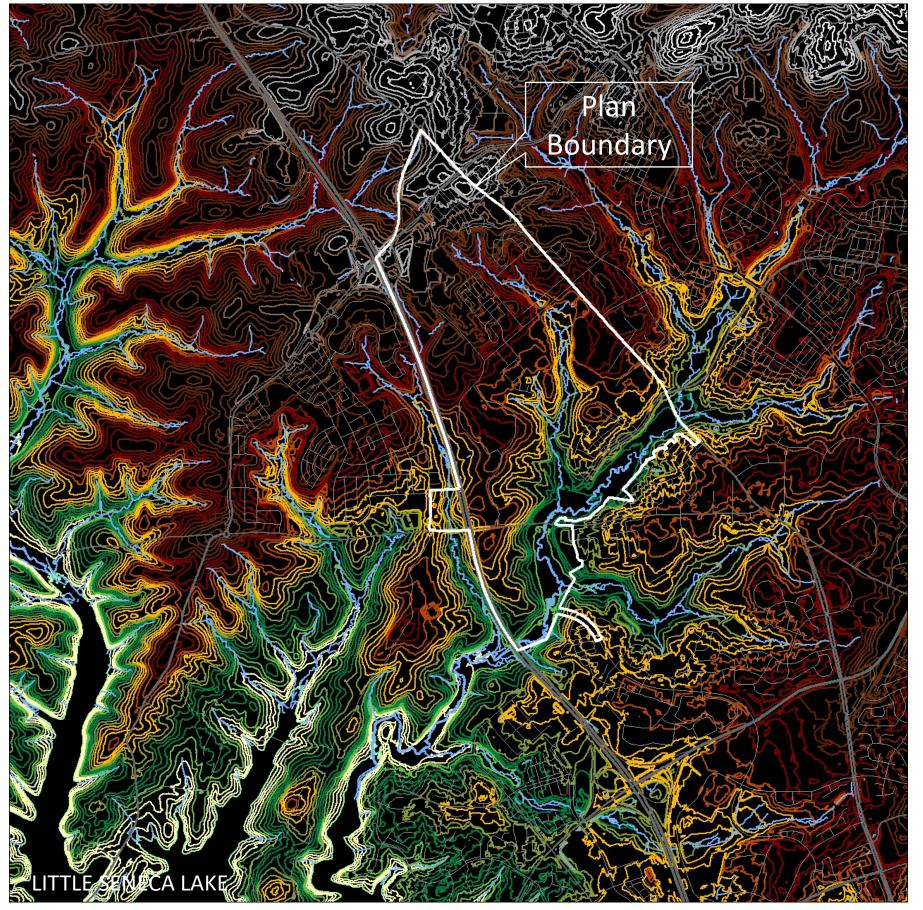


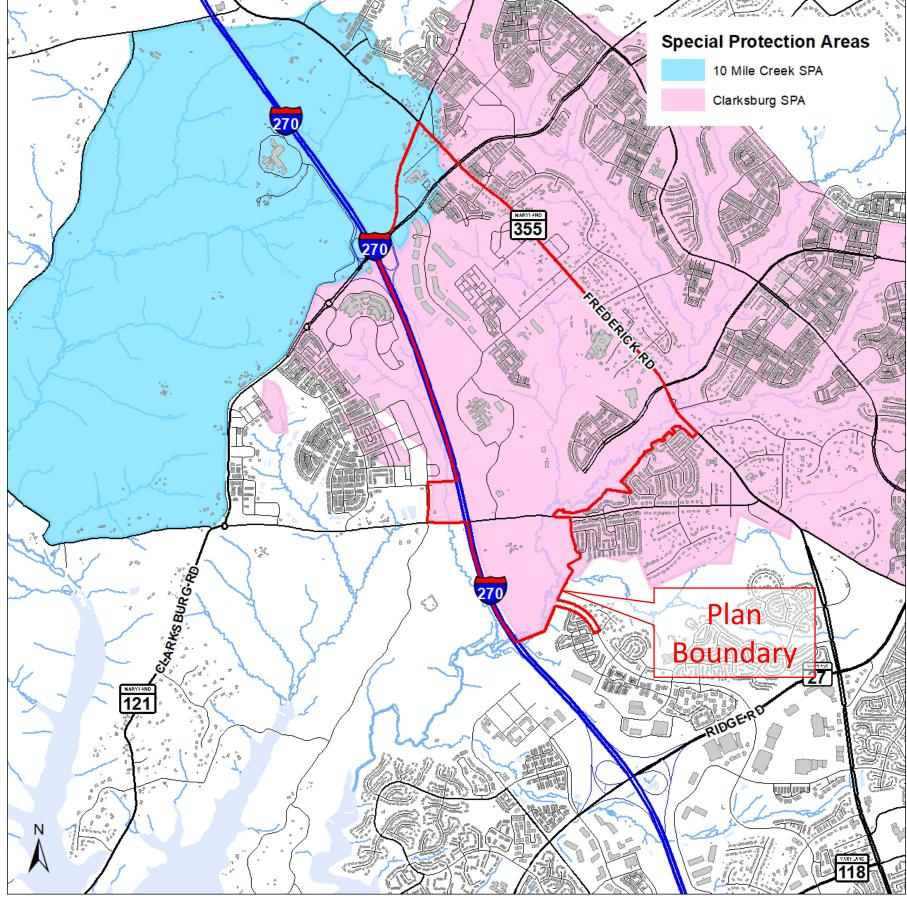
ENVIRONMENTAL RESILIENCE

- Climate change goals
- Find ways to support NetZero goals
- Infill/redevelopment opportunities to reduce impervious cover and increase tree canopy
- Ensure that desired environmental outcomes benefit all community members equitably
- Achieve environmental resiliency










URBAN DESIGN

- Examine the pattern of development
- Attract a broader mix of uses
- Enhance building and sustainable site design
- Create a seamless network of parks, trails, and public spaces
- Develop broad design guidance within the Plan area
- Re-examine transit stop locations
- Determine if urban design guidelines are necessary





PARKS AND PUBLIC OPEN SPACE

- Analyze and understand community needs
- Focus on improving equitable and inclusive access to facilities
- Assess any deficits and develop recommendations for improvements
- Explore sites to enhance park amenities
- Identify ways to improve bicycling, walking, and transit access to parks, trails, and open spaces





Plan Elements to Explore **COMMUNITY FACILITIES**

- Examine the existing and recommended community facilities
- Explore options to comprehensively serve this area with public sewer access



ECONOMIC DEVELOPMENT


- Capitalize on current strengths
- Support existing businesses and cultivate new ones
- Study market trends to inform the Plan's recommendations
- Examine ways to further reduce barriers to this important employment sector

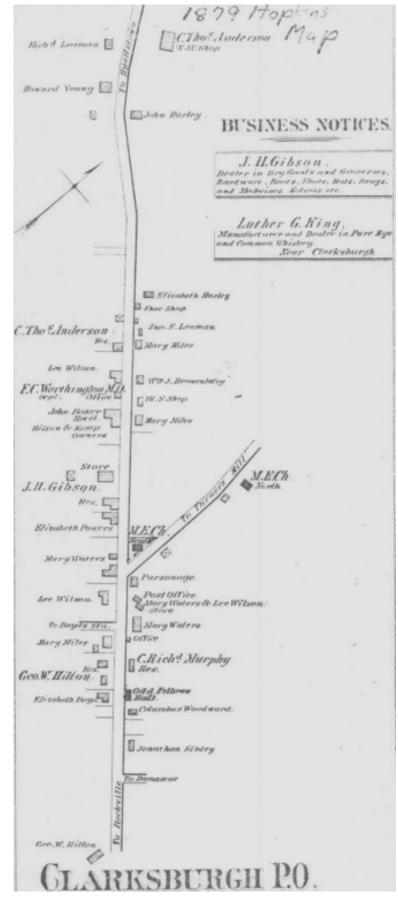


HISTORIC RESOURCES

- Clarksburg Historic District
- Clarksburg School (1909)
- Relate the story of Clarksburg's history
- Explore other sites that may be considered historic, such as the COMSAT building
- Investigate cultural context and heritage, cemeteries and archaeological sites
- Consider opportunities for historic interpretation and signage





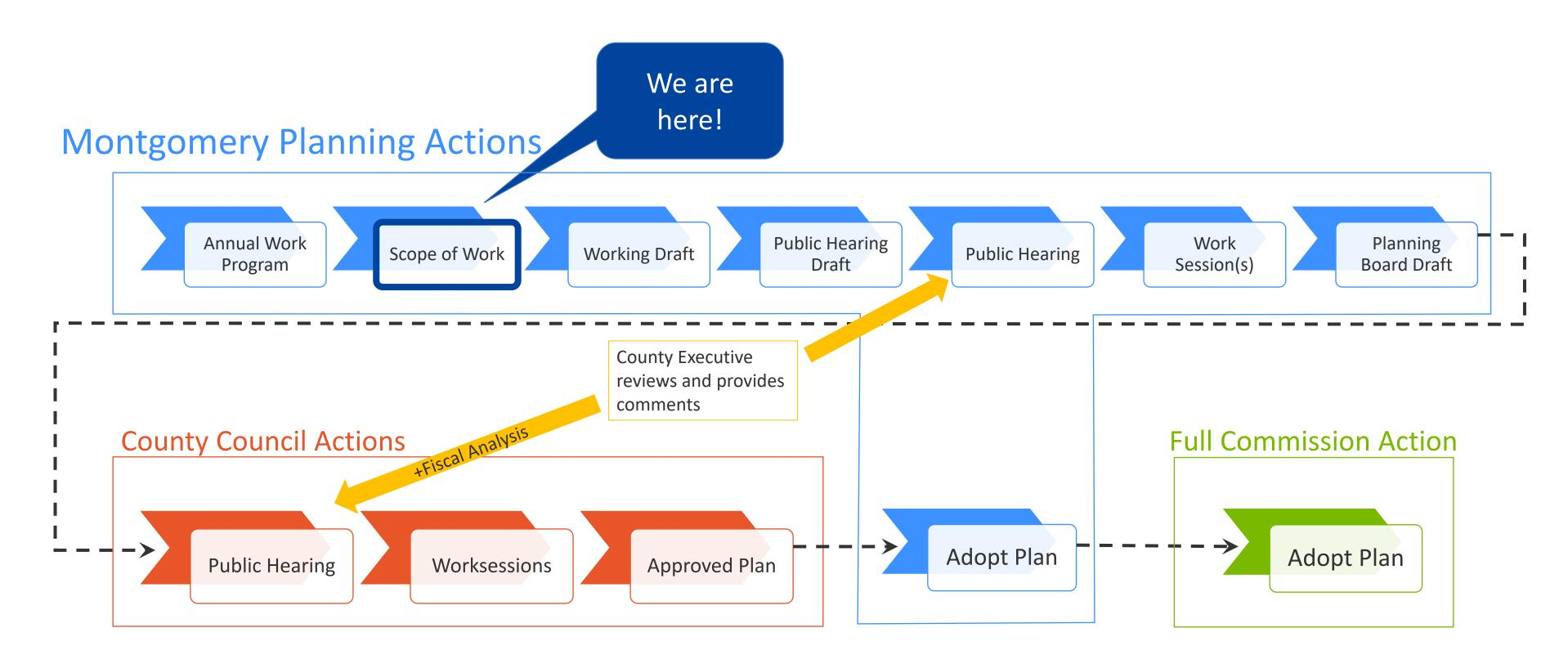


Community Engagement Strategy

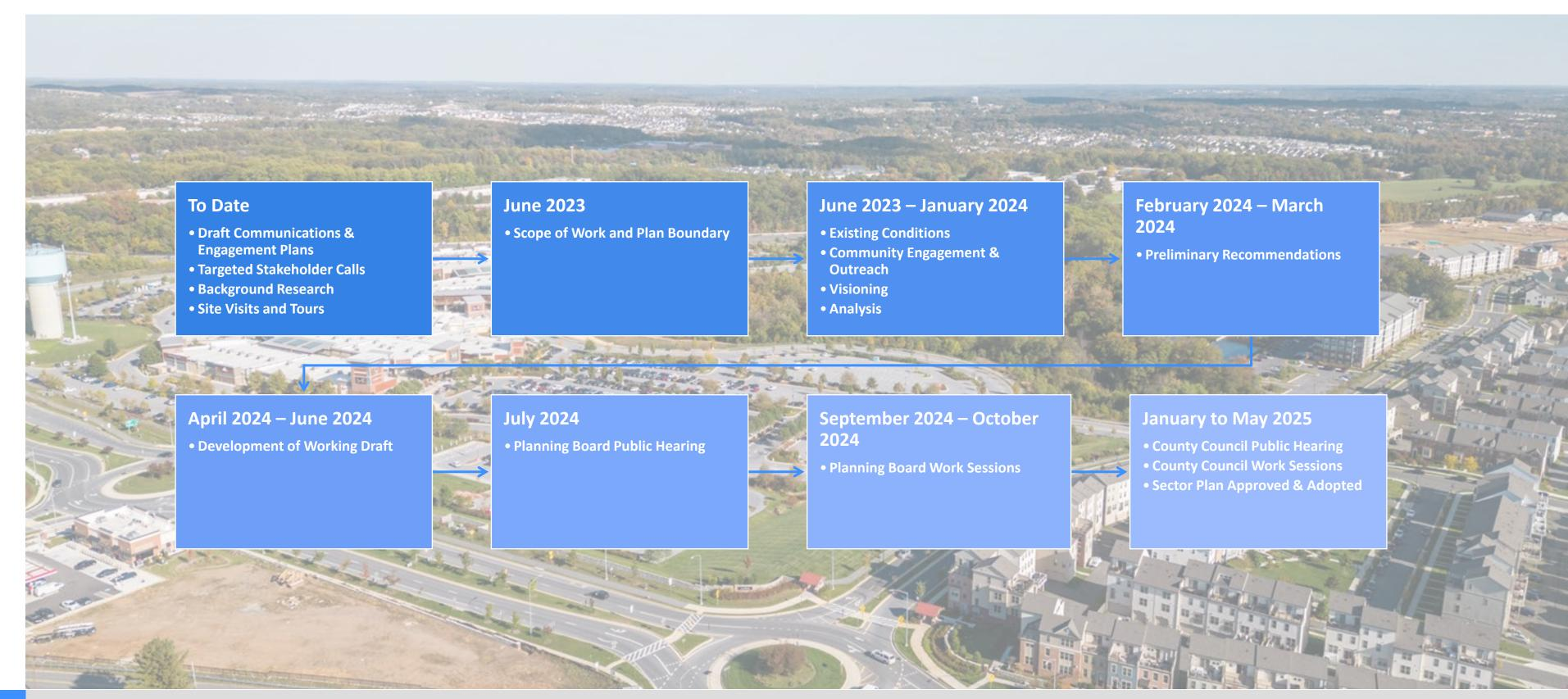
- Canvassing: door-knocking, resident interviews, business owner interviews, flyer distribution
- Virtual and in-person meetings
- Open House/Kick-off Meeting
- Fall listening sessions
- Pop-up events
- Community questionnaires
- Strategic partnerships with other agencies
- Website, social media, E-Letter, & Nextdoor



Master Plan Process



Timeline



Community Kick-Off Meeting

Wednesday, July 26th, 6:30 p.m. - 8:00 p.m. @ Clarksburg Neighborhood Park



